

Major Road:	BLANSHARD ST
Minor Road:	RAVINE WAY
Municipality:	District of Saanich
File Name:	Blanshard St and Ravine Way - October 2023.xlsx
Location #:	TIN001141
Count ID:	2023050
Date:	November 7, 2023
Day-of-week:	Tuesday

Intersection Type:	4-leg
Signalized:	Yes
Weather:	Partly cloudy, 12°

Vehicle Classification: Car, Trucks, Pedestrian, Bikes

Time of Day	Start	End	Duration
AM	07:30	09:30	02:00
MD	-	-	-
PM	14:00	18:00	04:00
Total	07:30	18:00	06:00

Notes

Comments

Tue Nov 7, 2023 Full Length (7:30 AM-9:30 AM, 2 PM-6 PM) All Classes (Motorcycles, Lights, Single-Unit Trucks, Articulated Trucks, Buses, Pedestrians, Bicycles on Road, Bicycles on Crosswalk) All Movements



**McElhanney** 

Provided by: McElhanney Kamloops 710 Laval Crescent, Kamloops, BC, V2C5P3, CA

ID: 1133543, Location: 48.457307, -123.376523, Site Code: TIN001141

Leg	Rav	ine Wa	y				Ravine	Way					Blan	shar	d St			Blansh	ard St					
Direction	East	bound					Westbo	und					Nort	hbou	ınd			Southb	ound					
Time	L	Т	R	U	Арр	Ped*	L	Т	R	U	Арр	Ped*	L	Т	R	U A	pp Ped	* L	Т	R	U	Арр	Ped*	Int
2023-11-07 7:30AM	0	28	39	0	67	0	8	31	0	0	39	2	0	0	1	0	1	4 11	488	4	0	503	2	610
7:45AM	0	30	43	0	73	5	11	46	0	0	57	3	0	0	0	0	0	7 20	561	15	0	596	5	726
Hourly Total	0	58	82	0	140	5	19	77	0	0	96	5	0	0	1	0	1 1	1 31	1049	19	0	1099	7	1336
8:00AM	0	28	56	0	84	0	20	66	0	0	86	7	0	0	0	0	0	7 14	543	15	0	572	2	742
8:15AM	0	44	52	0	96	0	23	46	0	0	69	1	0	0	0	0	0	3 19	555	13	0	587	4	752
8:30AM	0	27	58	0	85	1	24	38	0	0	62	3	0	0	0	0	0	5 11	623	12	0	646	4	793
8:45AM	0	36	38	0	74	5	25	38	0	0	63	5	0	0	0	0	0	7 11	503	9	0	523	3	660
Hourly Total	0	135	204	0	339	6	92	188	0	0	280	16	0	0	0	0	0 2	2 55	2224	49	0	2328	13	2947
9:00AM	0	24	34	0	58	0	19	45	0	0	64	6	0	0	1	0	1	4 10	559	9	0	578	6	701
9:15AM	0	26	44	0	70	0	22	38	0	0	60	3	0	0	0	0	0	3 11	525	10	0	546	1	676
Hourly Total	0	50	78	0	128	0	41	83	0	0	124	9	0	0	1	0	1	7 21	1084	19	0	1124	7	1377
2:00PM	0	41	69	0	110	6	39	58	0	0	97	5	0	0	0	0	0	3 17	370	12	0	399	2	606
2:15PM	0	34	54	0	88	5	31	88	0	0	119	6	0	0	0	0	0	5 10	397	12	0	419	3	626
2:30PM	0	39	75	0	114	5	42	80	0	0	122	10	0	0	0	0	<b>0</b> 1	1 4	387	8	0	399	3	635
2:45PM	0	43	66	0	109	4	37	91	0	0	128	3	0	0	0	0		) 14	379	10	0	403	2	640
Hourly Total	0	157	264	0	421	20	149	317	0	0	466	24	0	0	0	0	0 3		1533	42	0	1620	10	2507
3:00PM	0	47	65	0	112	13	38	87	0	0	125	4	0	0		0	<b>0</b> 1		484	10	0	502	4	739
3:15PM	0	46	66	0	112	5	29	110	0	0	139	2	0	0	0	0		7 7	493	21	0	521	1	772
3:30PM	0	42	44	0	86	3	32	97	0	0	129	8	0	0	0	0	0 1		450	20	0	476	6	691
3:45PM	0	43	58	0	101	9	31	113	0	0	144	5	0	0	0	0		5 4	453	23	0	480	7	725
Hourly Total	0	178	233	0	411	30	130	407	0	0	537	19	0	0	0	0	0 3		1880	74	0	1979	18	2927
4:00PM	0	53	80	0	133	0	24	113	0	0	137	6	0	0	0	0		7 14	461	21	0	496	8	766
4:15PM	0	56	64	0	120	0	35	102	0	0	137	3	0	0	0	0	-	3 4	491	24	0	519	4	776
4:30PM	0	44	72	0	116	0	28	102	0	0	146	8	0	0	0	0		7 11	491	18	0	520	- 3	782
4:45PM	0	62	64	0	126	0	44	123	0	0	140	8	0	0	0	0	0 11		496	26	0	529	6	822
Hourly Total	0	215	280	0	495	0	131	456	0	0	587	25	0	0	0		0 2		1939	89	0	2064	21	3146
5:00PM	0	66	78	0	144	2	34	430 96	0	0	130	23	0	0	0	0		7 7	468	14	0	489	1	763
5:15PM	0	39	63	0	102	5	27	100	0	0	127	- 1	0	0	0	0		3	459	14	0	474	0	703
5:30PM	0	37	73	0	1102	1	33	88	0	0	127	1	0	0	0	0		1 1	395	12	0	408	1	639
5:45PM	0	57	55	0	112	2	20	61	0	0	81	3	0	0	0	0	-	2 0	321	11	0	332	2	525
Hourly Total	0	199	269	0	468	10	114	345	0	0	459	7	0	0	0	0	0 1		1643	49		1703	4	2630
	_											,												
Total	0	992	1410	0	2402	71	676	1873	0	0	2549	105	0	0	2	0	<b>2</b> 15		11352	341		11917	80	16870
% Approach					-	-	26.5%				-	-			00% (		-		95.3%	2.9%		-	-	-
% Total			8.4%			-	4.0%					-	0% (		0% (		%	-	67.3%	2.0%			-	-
Motorcycles	0	4	5		9	-	1	9	0	0	10	-	0	0	0	0	0	- 0	39	0	0	39	-	58
% Motorcycles						-	0.1%				0.4%	-	0% (		0% (		%	- 0%				0.3%	-	0.3%
Lights	_		1386			-		1806				-	0		0		0	-	10916			11459		16275
% Lights						-	97.3% 9					-	0% (		0% (		%	-		96.2%			-	96.5%
Single-Unit Trucks	0	7	14		21	-	10		0	0	33	-		0	0		0	- 9			0	244	-	298
% Single-Unit Trucks						-	1.5%					-	0% (		0% (		%			1.5%			-	1.8%
Articulated Trucks	-	1		0	1	-	0		0	0	0	-		0	0		0	- 0	43		0	43	-	44
% Articulated Trucks			0%		0%	-	0%	0%			0%	-	0% (		0% (		%	- 0%				0.4%	-	0.3%
Buses		12		0	14	-	7		0	0	40	-		0	0		0	- 0	119		0	126	-	180
% Buses			0.1%			-	1.0%					-	0% (		0% (		%	- 0%		2.1%			-	1.1%
Bicycles on Road		2		0	5	-	0		0		2	-	<u> </u>	0	2		2	- 0	5		0	6	-	15
% Bicycles on Road	0%	0.2%	0.2%	0%	0.2%	-	0%	0.1%			0.1%	-	0% (			0% 100		- 0%	0%	0.3%		0.1%	-	0.1%
Pedestrians	-	-	-	-	-	70	-	-	-	-	-	99	-	-	-	-	- 15		-	-	-	-	77	1
% Pedestrians	-	-	-	-	-	98.6%	-	-	-	-	-	94.3%	-	-	-	-	- 96.2%		-	-	-	- 1	96.3%	-
Bicycles on Crosswalk	-	-	-	-	-	1	-	-	-	-	-	6	-	-	-	-		5 -	-	-	-	-	3	
% Bicycles on Crosswalk	1	_	-	-	-	1.4%	-	-	-	-	-	5.7%		_	-	-	- 3.8%	ál -	-	-	-	-	3.8%	-

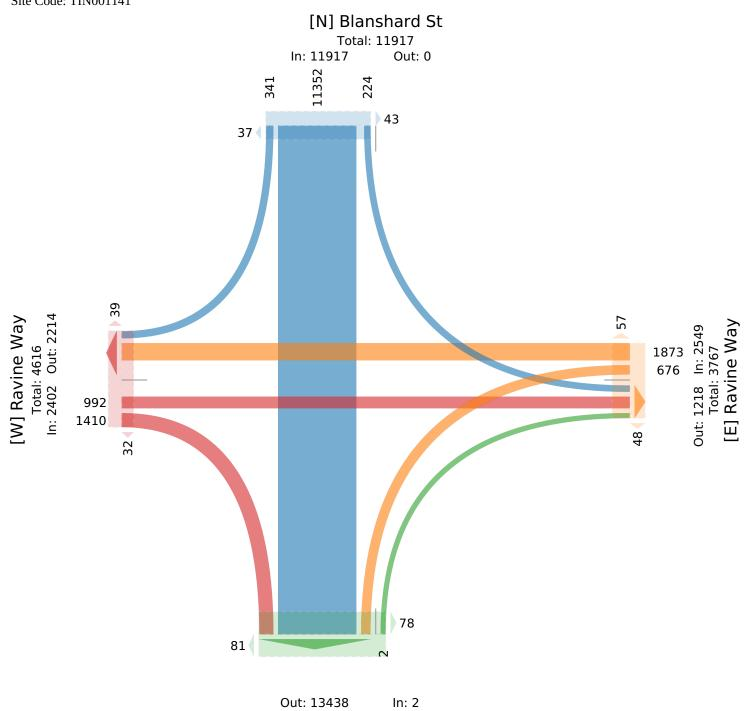
\*Pedestrians and Bicycles on Crosswalk. L: Left, R: Right, T: Thru, U: U-Turn

Tue Nov 7, 2023 Full Length (7:30 AM-9:30 AM, 2 PM-6 PM) All Classes (Motorcycles, Lights, Single-Unit Trucks, Articulated Trucks, Buses, Pedestrians, Bicycles on Road, Bicycles on Crosswalk) All Movements ID: 1133543, Location: 48.457307, -123.376523, Site Code: TIN001141





Provided by: McElhanney Kamloops 710 Laval Crescent, Kamloops, BC, V2C5P3, CA



Total: 13440 [S] Blanshard St

Tue Nov 7, 2023 AM Peak (7:45 AM - 8:45 AM) All Classes (Motorcycles, Lights, Single-Unit Trucks, Articulated Trucks, Buses, Pedestrians, Bicycles on Road, Bicycles on Crosswalk) All Movements ID: 1133543, Location: 48.457307, -123.376523, Site Code: TIN001141



McElhanney

Provided by: McElhanney Kamloops 710 Laval Crescent, Kamloops, BC, V2C5P3, CA

Leg Ravine Way Ravine Way Blanshard St Blanshard St Direction Eastbound Westbound Northbound Southbound App Ped\* Time Т R U App Ped\* L Т R U Т R U App Ped\* R U Ped\* L L L Т App Int 2023-11-07 7:45AM 0 30 43 0 73 11 46 0 0 57 0 0 0 0 0 20 561 15 0 596 5 726 8:00AM 0 28 56 0 84 0 20 66 0 0 86 7 0 0 0 0 0 14 543 15 0 572 2 742 44 52 96 23 46 0 69 19 555 13 0 587 4 752 8:15AM 0 0 0 0 1 0 0 0 0 0 3 27 12 8:30AM 0 58 0 85 1 24 38 0 0 62 3 0 0 0 0 0 5 11 623 0 646 4 793 Total 129 209 0 338 6 78 196 0 0 274 14 0 0 0 0 0 22 64 2282 55 0 2401 15 3013 0 0% 38.2% 61.8% 0% 28.5% 71.5% 0% 0% 0% 0% 0% 0% 2.7% 95.0% 2.3% 0% % Approach \_ \_ --**% Total** 0% 4.3% 6.9% 0% 11.2% 6.5% 0% 0% 0% 0% 0% 0% **0%** 2.1% 75.7% 1.8% 0% 79.7% 2.6% 9.1% PHF - 0.744 0.897 - 0.894 0.813 0.739 \_ 0.794 -0.800 0.915 0.900 - 0.928 0.949 \_ 0 0 0 Motorcycles 0 0 0 0 0 0 0 0 0 0 0 0 8 0 8 9 1 1 0% 0% 0% 0% 0% 0% 0% 0.3% % Motorcycles 0% 0% 0.5% 0% 0.3% 0% 0% 0% 0.4% 0% 0% 0.3% 2885 0 124 203 327 75 186 261 0 0 0 0 2183 0 2297 Lights 0 0 0 0 61 53 % Lights 0% 96.1% 97.1% 0% 96.7% 96.2% 94.9% 0% 0% **95.3%** 0% 0% 0% 0% 95.3% 95.7% 96.4% 0% **95.7%** 95.8% -77 Single-Unit Trucks 0 1 3 0 4 2 6 0 0 8  $0 \ 0 \ 0 \ 0$ 0 3 61 1 0 65 2.7% 0% 0% 0% 0% 4.7% 2.6% % Single-Unit Trucks 0% 0.8% 1.4% 0% 1.2% 2.6% 3.1% 0% 0% 2.9% 1.8% 0% 2.7% -Articulated Trucks 0 0 0 0 0 0 0 17 0 18 0 1 0 0 1 0 0 0 0 0 17 0.7% % Articulated Trucks 0% 0% 0% 0% 0% 0% 0% **0.7%** 0.6% 0% 0.8% 0% 0% 0.3% 0% 0% 0% 0% -0% Buses 0 2 1 0 3 1 3 0 0 4 0 0 0 0 0 0 12 0 0 12 19 % Buses 0% 1.6% 0.5% 0% 0.9% 1.3% 1.5% 0% 0% 1.5% 0% 0% 0% 0% \_ 0% 0.5% 0% 0% 0.5% 0.6% Bicycles on Road 0 1 1 0 2 0 1 0 0 1 0 0 0 0 0 0 1 1 0 2 5 % Bicycles on Road 0% 0.8% 0.5% 0% 0.6% 0% 0.5% 0% 0% 0.4% 0% 0% 0% 0% \_ 0% 0% 1.8% 0% 0.1% 0.2% Pedestrians 6 14 21 13 - 100% - 100% - 95.5% - 86.7% % Pedestrians ----------------Bicycles on Crosswalk 0 -\_ \_ ---\_ --\_ 0 ----\_ \_ \_ --\_ 2 % Bicycles on Crosswalk -0% -0% -4.5% - 13.3% \_ \_ \_ \_ \_ \_ \_ \_ --\_ -\_ \_ -

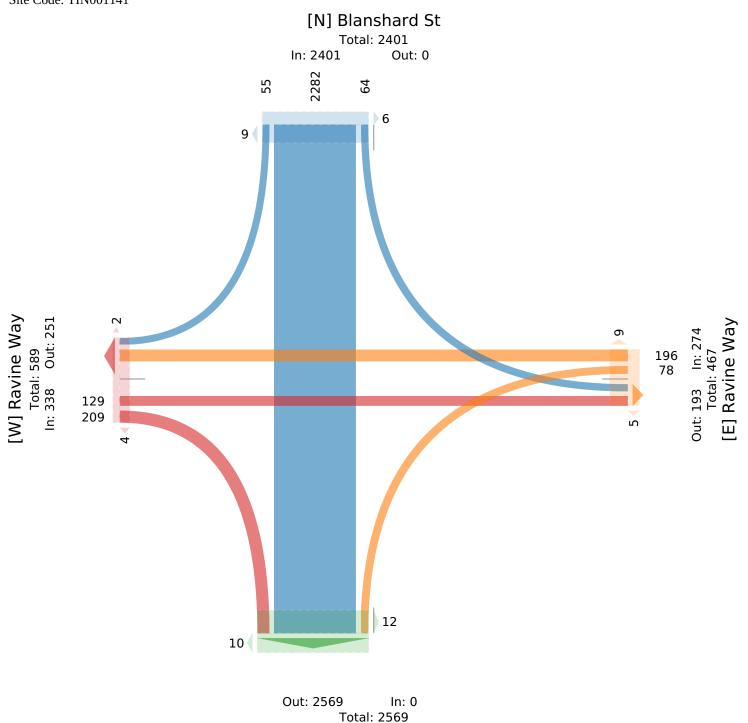
 $^{*}$ Pedestrians and Bicycles on Crosswalk. L: Left, R: Right, T: Thru, U: U-Turn

Tue Nov 7, 2023 AM Peak (7:45 AM - 8:45 AM) All Classes (Motorcycles, Lights, Single-Unit Trucks, Articulated Trucks, Buses, Pedestrians, Bicycles on Road, Bicycles on Crosswalk) All Movements ID: 1133543, Location: 48.457307, -123.376523, Site Code: TIN001141





Provided by: McElhanney Kamloops 710 Laval Crescent, Kamloops, BC, V2C5P3, CA



[S] Blanshard St

Tue Nov 7, 2023

PM Peak (4 PM - 5 PM) - Overall Peak Hour All Classes (Motorcycles, Lights, Single-Unit Trucks, Articulated Trucks, Buses, Pedestrians, Bicycles on Road, Bicycles on Crosswalk) All Movements



McElhanney

Provided by: McElhanney Kamloops 710 Laval Crescent, Kamloops, BC, V2C5P3, CA

ID: 1133543, Location: 48.457307, -123.376523, Site Code: TIN001141

Leg	Rav	ine Wa	у				Ravine	Way					Bla	nsha	rd S	t			Blansha	ard St					
Direction	East	bound					Westbo	und						thbo					Southb	ound					
Time	L	Т	R	U	App P	ed*	L	Т	R	U	Арр	Ped*	L	Т	R	U A	App	Ped*	L	Т	R	U	Арр	Ped*	Int
2023-11-07 4:00PM	0	53	80	0	133	0	24	113	0	0	137	6	0	0	0	0	0	7	14	461	21	0	496	8	766
4:15PM	0	56	64	0	120	0	35	102	0	0	137	3	0	0	0	0	0	3	4	491	24	0	519	4	776
4:30PM	0	44	72	0	116	0	28	118	0	0	146	8	0	0	0	0	0	7	11	491	18	0	520	3	782
4:45PM	0	62	64	0	126	0	44	123	0	0	167	8	0	0	0	0	0	12	7	496	26	0	529	6	822
Total	0	215	280	0	495	0	131	456	0	0	587	25	0	0	0	0	0	29	36	1939	89	0	2064	21	3146
% Approach	0%	43.4%	56.6%	)%	-	-	22.3%	77.7%	0%	0%	-	-	0%	0%	0%	0%	-	-	1.7%	93.9%	4.3%	0%	-	-	-
% Total	0%	6.8%	8.9%	)% :	15.7%	-	4.2%	14.5%	0%	0% :	18.7%	-	0%	0%	0%	0%	0%	-	1.1%	61.6%	2.8%	0% (	65.6%	-	-
PHF	-	0.867	0.875	-	0.930	-	0.744	0.925	-	-	0.877	-	-	-	-	-	-	-	0.643	0.977	0.856	-	0.975	-	0.957
Motorcycles	0	2	2	0	4	-	0	1	0	0	1	-	0	0	0	0	0	-	0	8	0	0	8	-	13
% Motorcycles	0%	0.9%	0.7%	)%	0.8%	-	0%	0.2%	0%	0%	0.2%	-	0%	0%	0%	0%	-	-	0%	0.4%	0%	0%	0.4%	-	0.4%
Lights	0	210	278	0	488	-	130	447	0	0	577	-	0	0	0	0	0	-	35	1896	84	0	2015	-	3080
% Lights	0%	97.7%	99.3%	)% 9	98.6%	-	99.2%	98.0%	0%	0% 9	98.3%	-	0%	0%	0%	0%	-	-	97.2%	97.8%	94.4%	0% 9	97.6%	-	97.9%
Single-Unit Trucks	0	1	0	0	1	-	1	4	0	0	5	-	0	0	0	0	0	-	1	22	4	0	27	-	33
% Single-Unit Trucks	0%	0.5%	0%	)%	0.2%	-	0.8%	0.9%	0%	0%	0.9%	-	0%	0%	0%	0%	-	-	2.8%	1.1%	4.5%	0%	1.3%	-	1.0%
Articulated Trucks	0	0	0	0	0	-	0	0	0	0	0	-	0	0	0	0	0	-	0	4	0	0	4	-	4
% Articulated Trucks	0%	0%	0%	)%	0%	-	0%	0%	0%	0%	0%	-	0%	0%	0%	0%	-	-	0%	0.2%	0%	0%	0.2%	-	0.1%
Buses	0	2	0	0	2	-	0	3	0	0	3	-	0	0	0	0	0	-	0	9	1	0	10	-	15
% Buses	0%	0.9%	0%	)%	0.4%	-	0%	0.7%	0%	0%	0.5%	-	0%	0%	0%	0%	-	-	0%	0.5%	1.1%	0%	0.5%	-	0.5%
Bicycles on Road	0	0	0	0	0	-	0	1	0	0	1	-	0	0	0	0	0	-	0	0	0	0	0	-	1
% Bicycles on Road	0%	0%	0%	)%	0%	-	0%	0.2%	0%	0%	0.2%	-	0%	0%	0%	0%	-	-	0%	0%	0%	0%	0%	-	0%
Pedestrians	-	-	-	-	-	0	-	-	-	-	-	23	-	-	-	-	-	29	-	-	-	-	-	21	
% Pedestrians	-	-	-	-	-	-	-	-	-	-	-	92.0%	-	-	-	-	-	100%	-	-	-	-	-	100%	-
Bicycles on Crosswalk	-	-	-	-	-	0	-	-	-	-	-	2	-	-	-	-	-	0	-	-	-	-	-	0	
% Bicycles on Crosswalk	-	-	-	-	-	-	-	-	-	-	-	8.0%	-	-	-	-	-	0%	-	-	-	-	-	0%	-

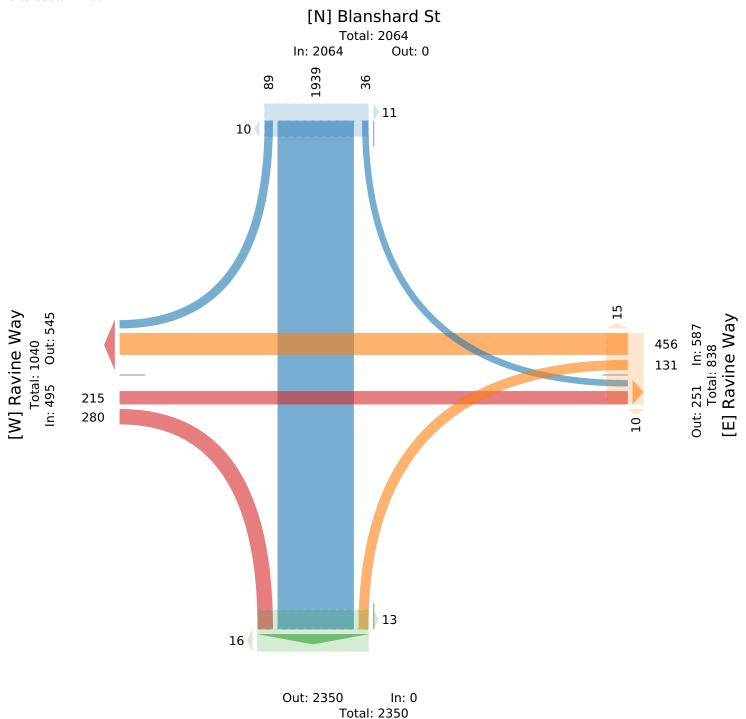
\*Pedestrians and Bicycles on Crosswalk. L: Left, R: Right, T: Thru, U: U-Turn

Tue Nov 7, 2023 PM Peak (4 PM - 5 PM) - Overall Peak Hour All Classes (Motorcycles, Lights, Single-Unit Trucks, Articulated Trucks, Buses, Pedestrians, Bicycles on Road, Bicycles on Crosswalk) All Movements ID: 1133543, Location: 48.457307, -123.376523, Site Code: TIN001141





Provided by: McElhanney Kamloops 710 Laval Crescent, Kamloops, BC, V2C5P3, CA



[S] Blanshard St